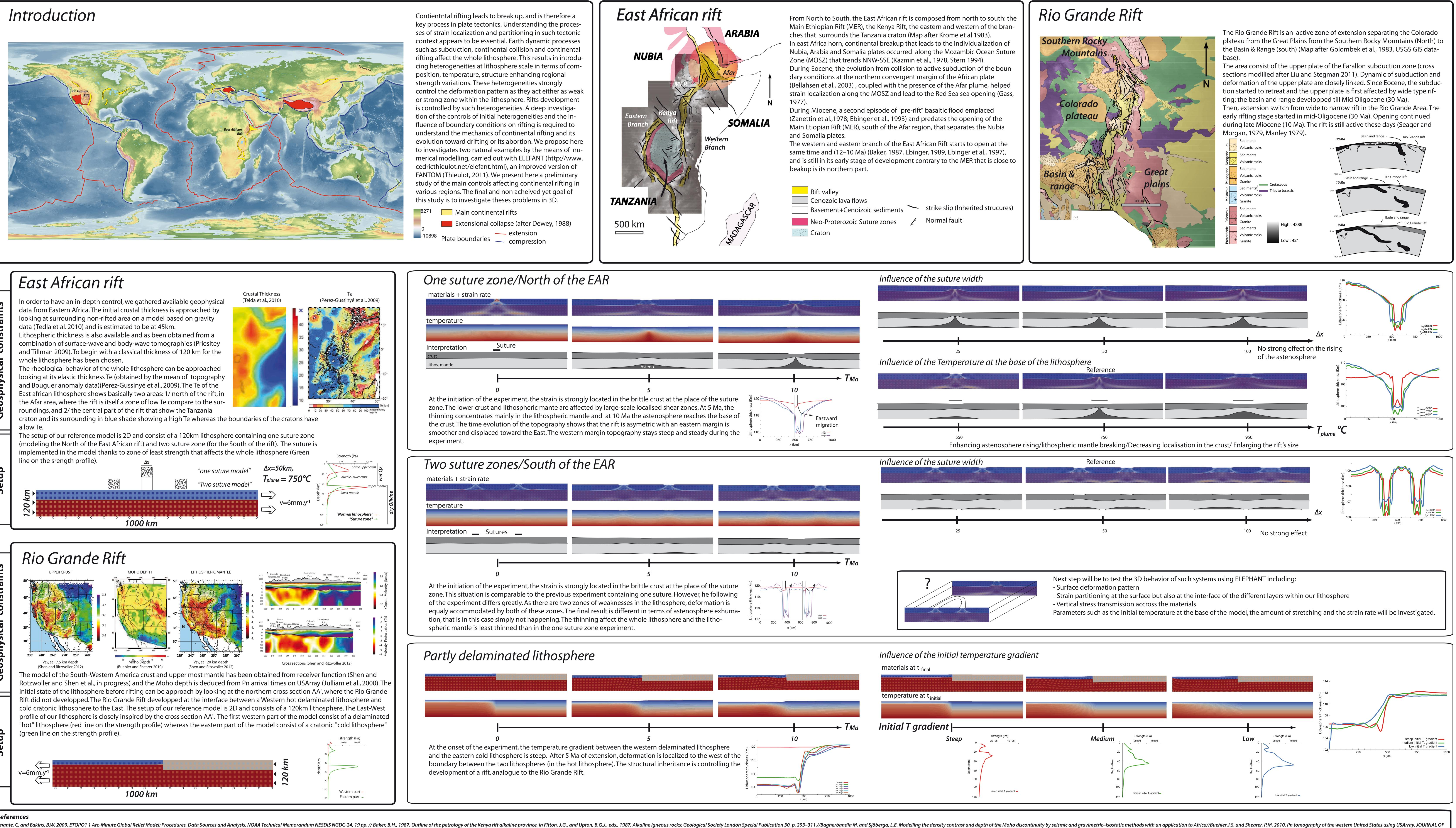
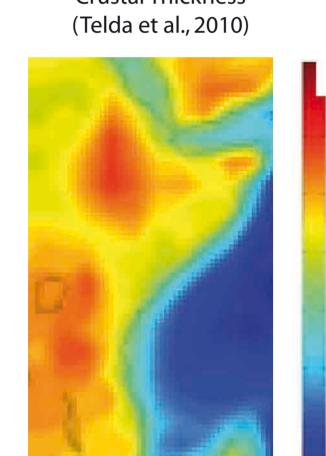
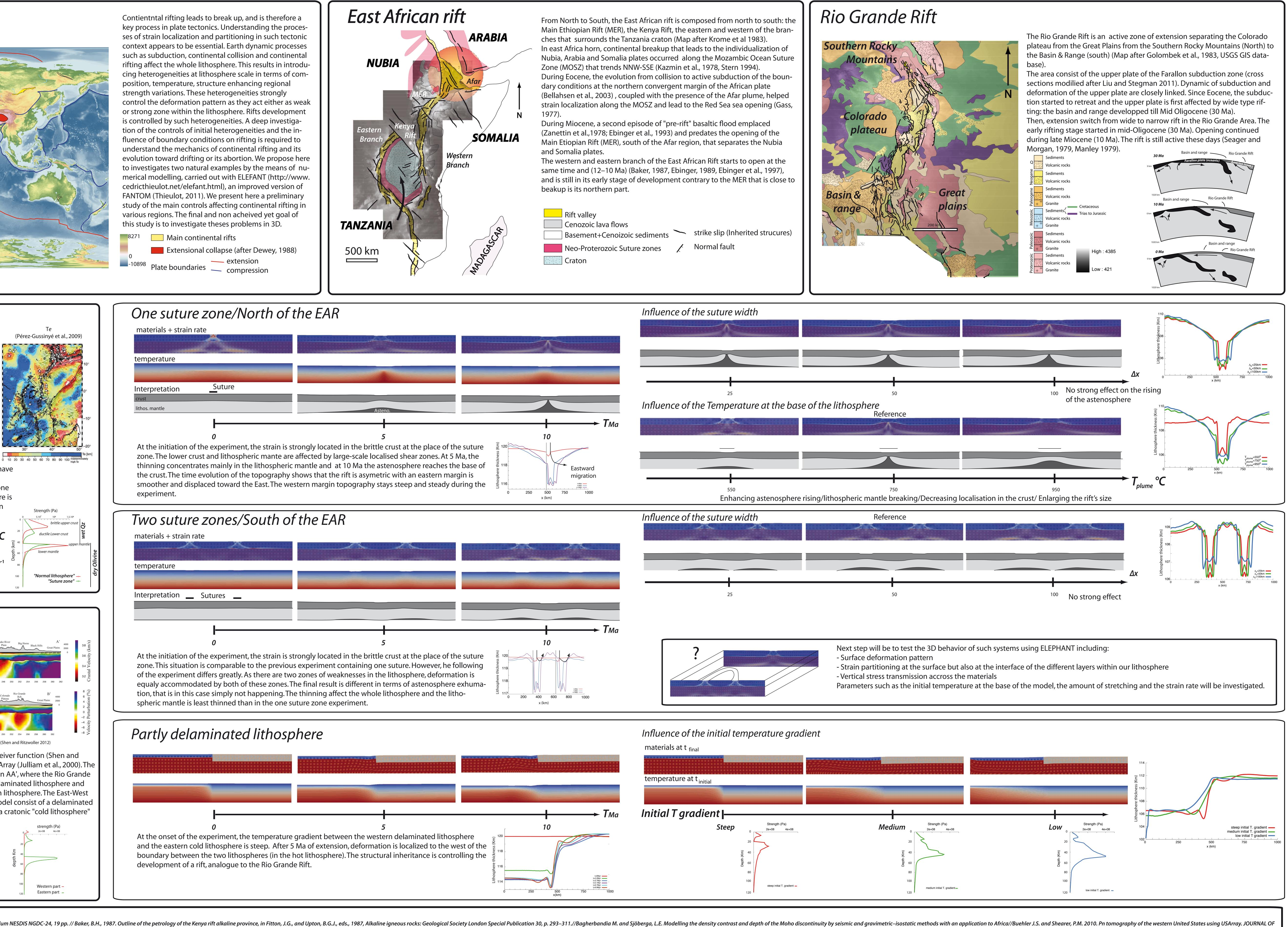
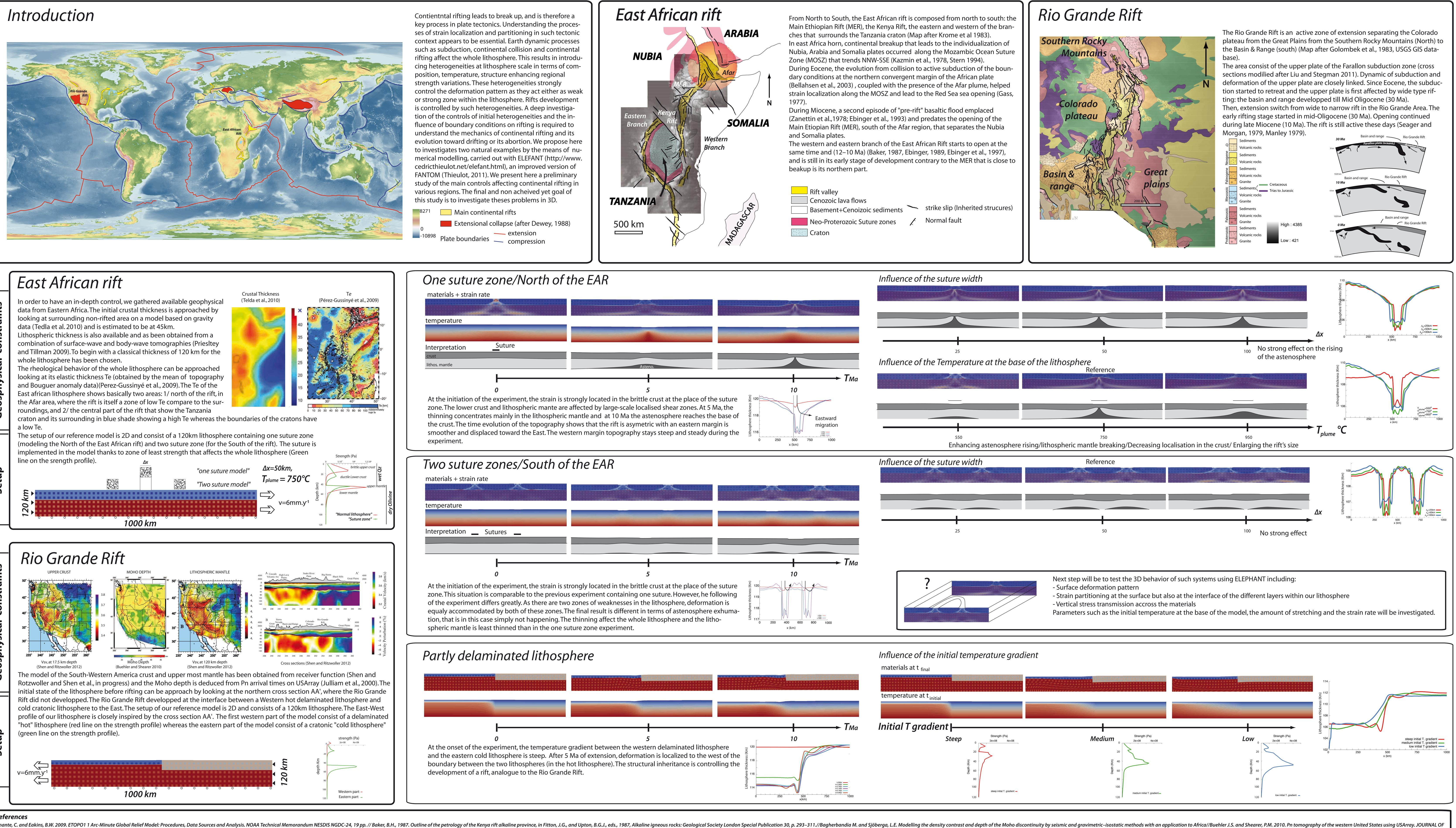


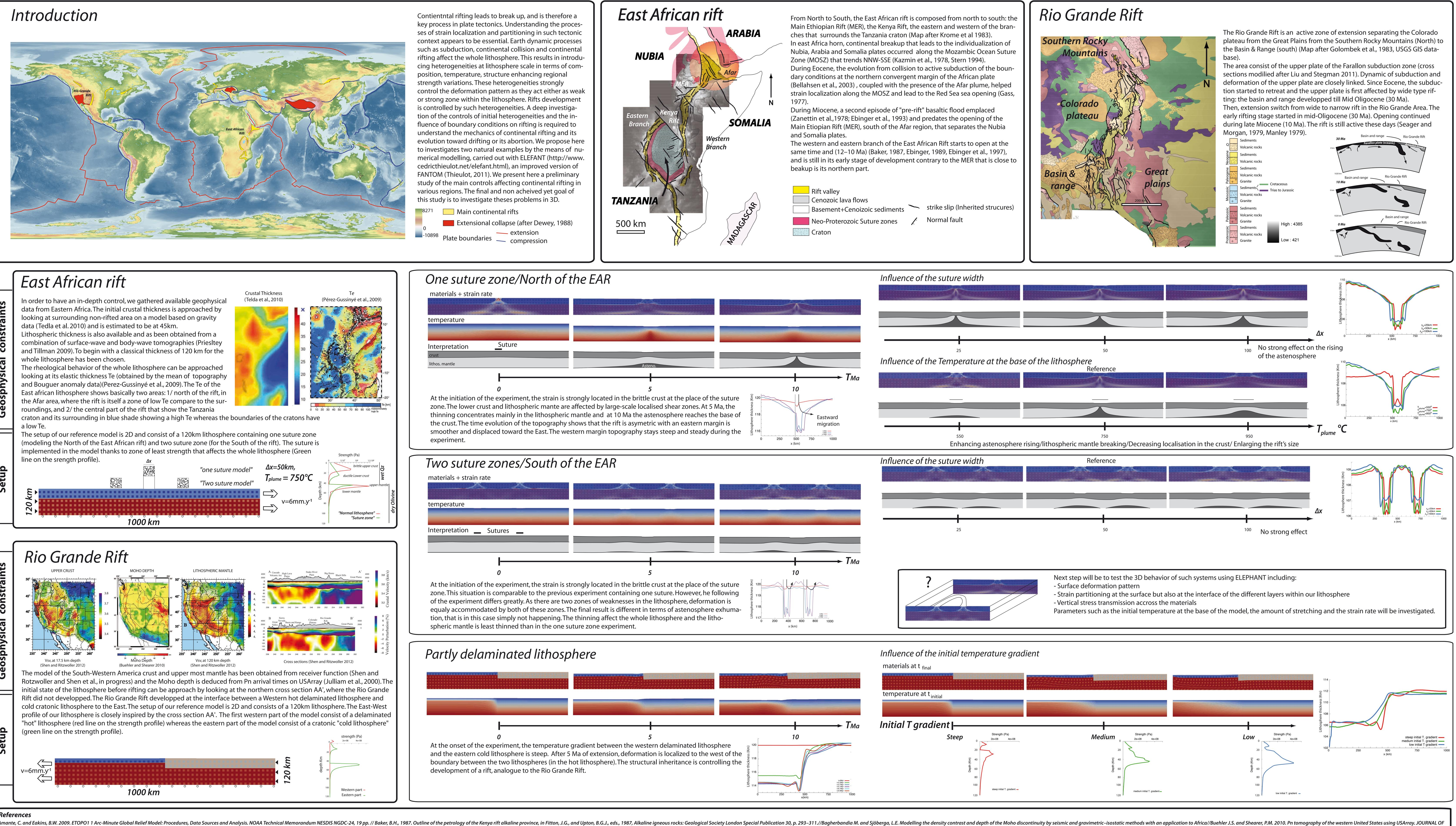
Control of initial heterogeneities and boundary conditions on the deformation partitioning of continental rift: a comparison between Rio Grande Rift and Main Ethiopian Rift.

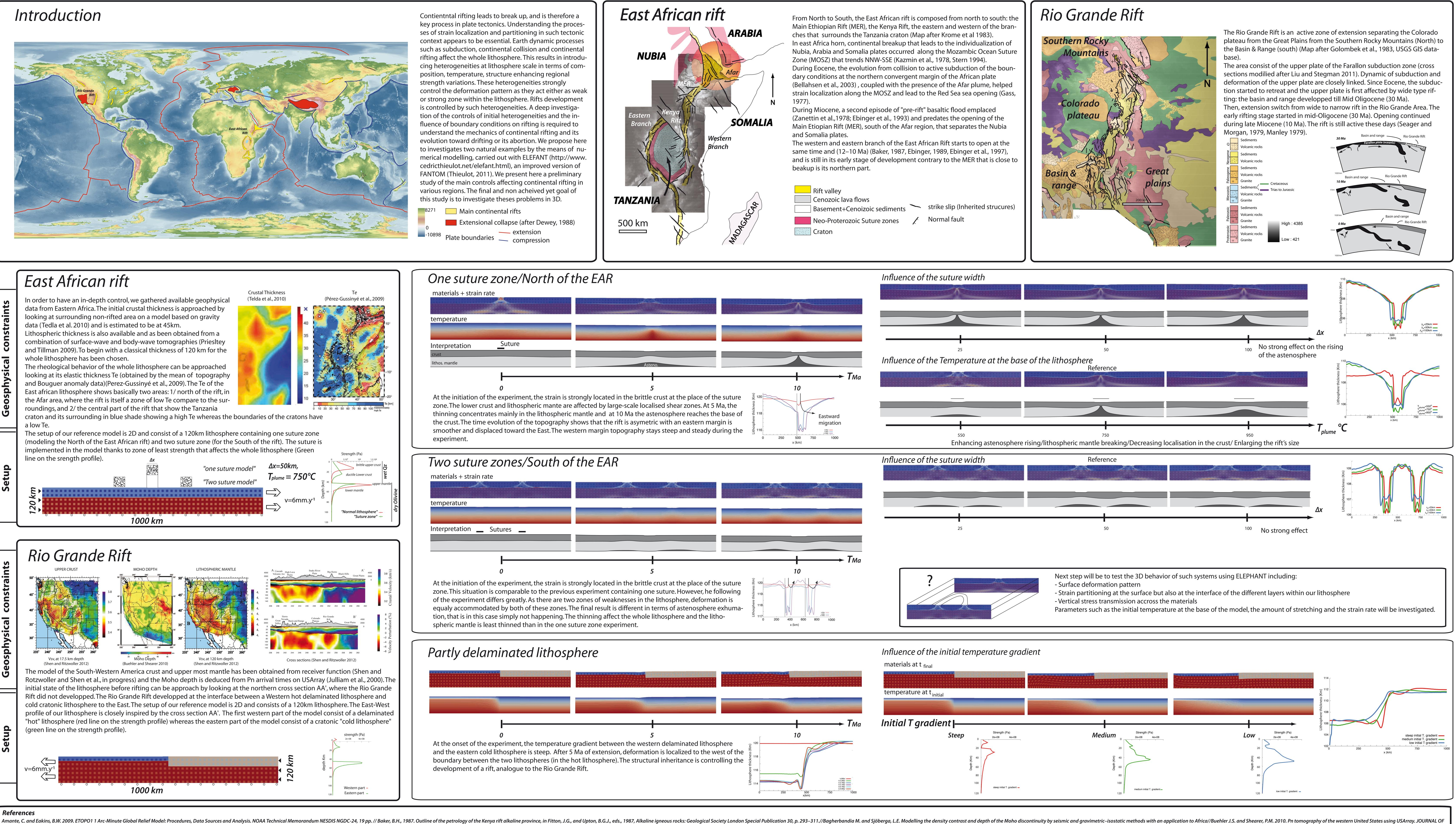












References

rest end basin, Rio Grande Rift: structure, rate of the stress in the western united states. Tectonic and Brown, L.1983. Tectonic and geological Society [London] Journal, v. 154, p. 947–960.//Binger, C. J., 1989. Tectonic development of the stress in the western united states. Tectonophysics, 94, 483-507.//Korrnel, T., Acocella, V., and Abebel, B. 2004. The stress in the stress 1. Ex and Structure of the Espaiiola basin, Rio Grande rift, New Mexico, In: R.E. Riecker (E!. ditor), Rio Grande Rift: Tectonics and Magmatism. American Geophysical Union. Washington, D.C. pp. 71-86.//Pérez-Gussinyé, M., Vergés, J., Fullea, J., Lowry, A.R. 2009. Effective elastic thickness of Africa and its relationship to other proxies for lithospheric structure of the Espaiiola basin, Rio Grande Rift: Tectonics and Magmatism. American Geophysical Union. Washington, D.C. pp. 71-86.//Pérez-Gussinyé, M., Vergés, J., Fullea, J., Lowry, A.R. 2009. Effective elastic thickness of Africa and its relationship to other proxies for lithospheric structure of the Espaiiola basin, Rio Grande Rift: Tectonics and Ker 12-124//Pulliam J., S. P. Grande Rift in southern Chinany, F. Relationship between the upper mantle high velocity seismic lid and the continental lithosphere. Lithos 109 (2009) 112-124//Pulliam J., S. P. Grande Rift in southern New Mexico, west Texas, and northern New Mexico, west Texas, and northern Chinany, F. Relationship between the upper mantle high velocity seismic lid and the continental lithosphere. Lithos 109 (2009) 112-124//Pulliam J., S. P. Grande Rift in southern New Mexico, west Texas, and northern Chinany, F. Relationship between the upper mantle high velocity seismic lid and the continental lithosphere. Lithos 109 (2009) 112-124//Pulliam J., S. P. Grande Rift in southern New Mexico, west Texas, and northern Chinany, F. Relationship between the upper mantle high velocity seismic lid and the continental lithosphere. Lithos 109 (2009) 112-124//Pulliam J., S. P. Grande Rift in southern New Mexico, west Texas, and northern Chinany, F. Relationship between the upper mantle high velocity seismic lid and the continental lithosphere. Lithos 109 (2009) 112-124//Pulliam J., S. P. Grande Rift in southern New Mexico, west Texas, and northern Chinany, F. Relationship between the upper mantle high velocity seismic lid and the continental lithosphere. Lithos 109 (2009) 112-124//Pulliam J., S. P. Grande Rift in southern New Mexico, west Texas, and northern Ne 12 In Crustal thickness map of Africa derived from a global gravity field model using Euler deconvolution. Geophys. J. Int. Geodynamics and tectonics, 187, 1-9//Thieulot, C., 2011. Two- and three-dimensional numerical model using Euler deconvolution. Geophys. J. Int. Geodynamics and tectonics, 187, 1-9//Thieulot, C., 2011. Two- and three-dimensional numerical model using Euler deconvolution. Geophys. J. Int. Geodynamics and tectonics, 187, 1-9//Thieulot, C., 2011. Two- and three-dimensional numerical model using Euler deconvolution. Geophys. J. Int. Geodynamics and tectonics, 187, 1-9//Thieulot, C., 2011. Two- and three-dimensional numerical model using Euler deconvolution. Geophys. J. Int. Geodynamics and tectonics, 187, 1-9//Thieulot, C., 2011. Two- and three-dimensional numerical model using Euler deconvolution. Geophys. J. Int. Geodynamics and tectonics, 187, 1-9//Thieulot, C., 2011. Two- and three-dimensional numerical model using Euler deconvolution. Geophys. J. Int. Geodynamics and tectonics, 187, 1-9//Thieulot, C., 2011. Two-and three-dimensional numerical model using Euler deconvolution. Geophys. J. Int. Geodynamics and tectonics, 187, 1-9//Thieulot, C., 2011. Two-and three-dimensional numerical model using Euler deconvolution. Geophys. J. Int. Geodynamics and tectonics, 187, 1-9//Thieulot, C., 2011. Two-and three-dimensional numerical model using Euler deconvolution. Geophys. J. Int. Geodynamics and tectonics, 187, 1-9//Thieulot, C., 2011. Two-and three-dimensional numerical model using Euler deconvolution. Geophys. J. Int. Geodynamics and tectonics, 187, 1-9//Thieulot, C., 2011. Two-and three-dimensional numerical model using Euler deconvolution. Geophys. J. Int. Geodynamics and tectonics, 187, 1-9//Thieulot, C., 2011. Two-and three-dimensional numerical model using Euler deconvolution. Geophys. J. Int. Geodynamics and tectonics, 187, 1-9//Thieulot, C., 2011. Two-and three-dimensional numerical model using Euler deconvolution. Geophys. J. Int. Geodynamics and tectonics, 187, 1-9//Thieulot, C., 2011. for the solution of geological problems. Physics of the Earth and Planetary Interiors, doi:10.1016/j.pepi.2011.06.011.

CédricThieulot^{1,2}, Melody Philippon¹, Dimitrios Sokoutis^{1,3}, Jolante van Wijk⁴, Enrst Willingshofer¹ & Sierd A.P.L. Cloetingh¹ 1. Faculty of Geosciences, Departement of Earth Sciences. Budapestlaan 4. 3584 CD Utrecht (m.m.b.philippon@uu.nl

2. PGP. Sem Selands vei 24 NO-0316 Oslo NORWAY

B. Department of Geosciences, University of Oslo, PO Box 1047 Blindern, N-0316 Oslo, Norway 4. University of Houston. Department of Earth and Atmospheric Sciences312 Science & Research 1 Rm #312Houston, TX 77204-5007 T53F-2732

SAGUFALL MEETING

UiO: University of Oslo

